Belford

DWMP Drainage Community Summary NORTHUMBRIAN WATER (iving water



Properties at Risk of Flooding Internally



2045



Investment



Storm overflows spilling to Rivers



Storm overflows spilling to Bathing Waters



Manholes at Risk of Pollution



Number of spills to the **Environment**

2020

Investment







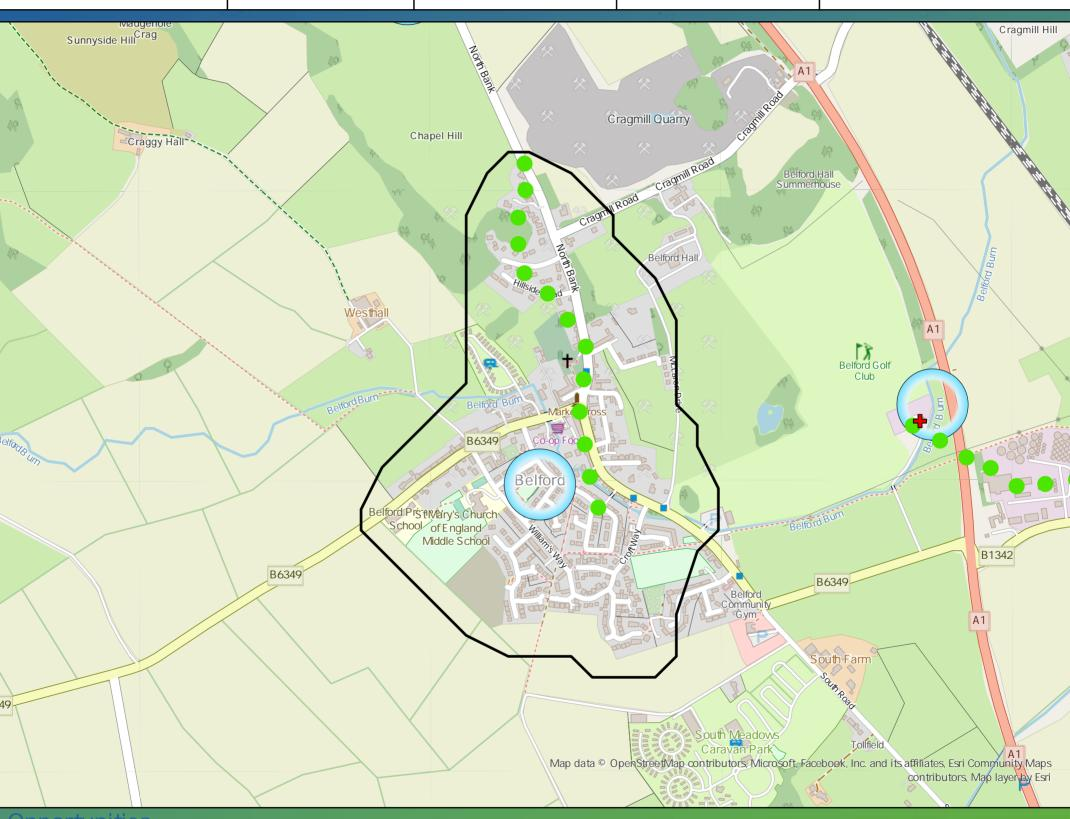




Strategic Area of Conservation



for Ecology



3rd Party Stakeholder

WINEP Programme

Storm Overflow Programme

Blue Green Corridor

Storm Overflow Removal Drainage Communities

This is drainage community reference DC_01 which is within the Belford area.

The drainage community is classified as low priority based upon it containing a river water asset discharging to an area without environmental concerns.

The DWMP recommends that storage at the storm overflow(s) and storage in the catchment is created to manage and improve spill and flooding performance.

The application of growth in the catchment has shown that no investment is required at the sewage treatment works.



£1,520,000



£1,350,000

Belford





Properties at Risk of Flooding Internally



2045



Post



Belford

Belford Prist Mary's Church school of England Middle School

Storm overflows spilling to Rivers



Storm overflows spilling to Bathing Waters



Manholes at Risk of Pollution



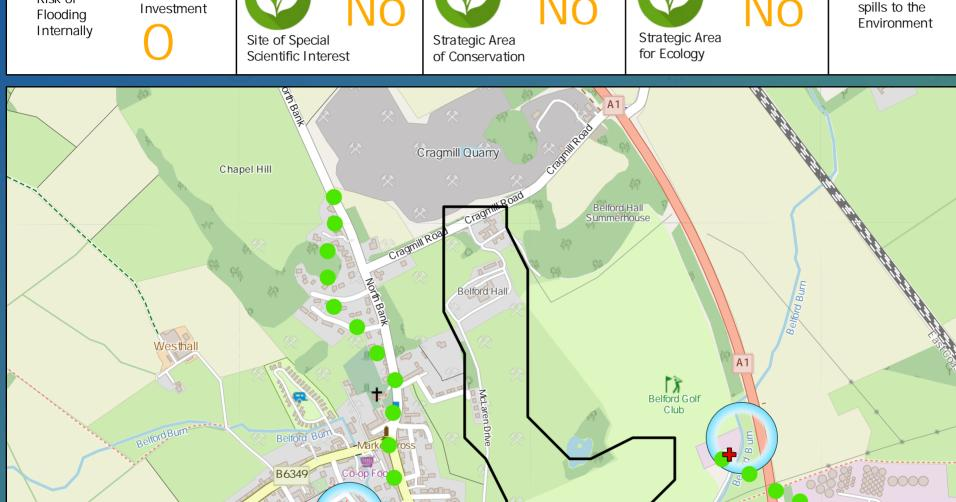




2020

2045

Investment



3rd Party Stakeholder

B6349

WINEP Programme

Storm Overflow Programme

Blue Green Corridor

Storm Overflow Removal

Drainage Communities

This is drainage community reference DC_02 which is within the Belford area.

The drainage community is classified as low priority based upon it containing a river water asset discharging to an area without environmental concerns.

B6349

outh Farm

Tollfield

The DWMP recommends that no investment is required due to the performance of the storm overflow and level of internal property flood risk in the catchment. The catchment will be monitored for future change.

The application of growth in the catchment has shown that no investment is required at the sewage treatment works.

Belford

South Meadows

Caravan Park





B1342

Map data © OpenStreetMap contributors, Microsoft, Facebook, Inc. and its affiliates, Esri Community Maps

contributors, Map layer by Esri

Benefit

DWMP Drainage Community Summary Belford

NORTHUMBRIAN WATER living water





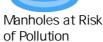






Storm overflows spilling to Bathing Waters







Number of spills to the Environment 2020

Investment





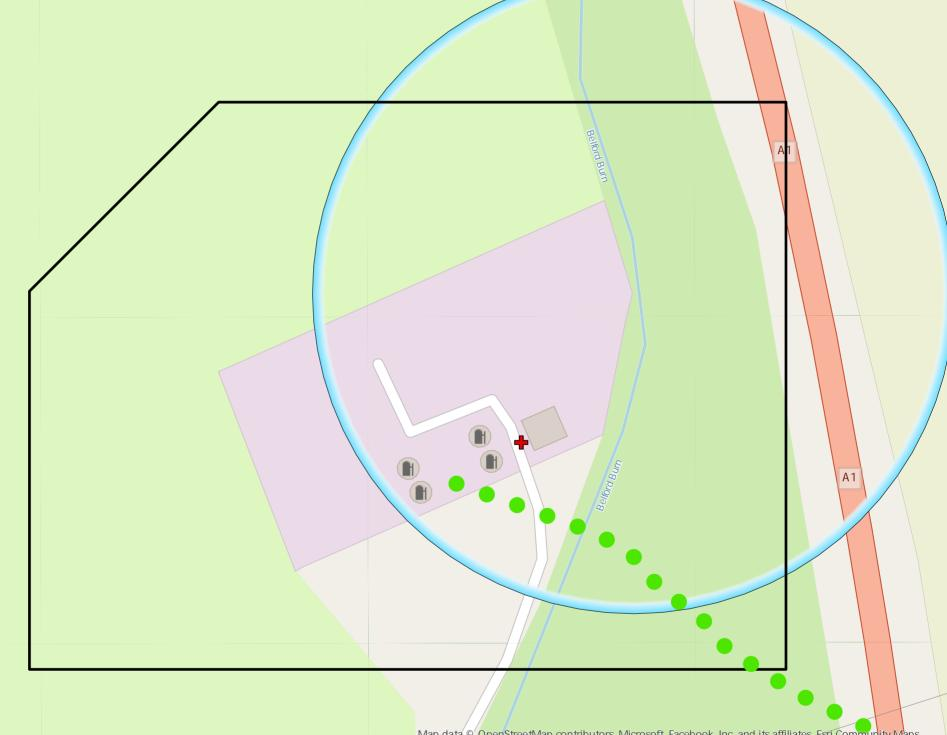
Site of Special Scientific Interest



Strategic Area of Conservation



Strategic Area for Ecology



Map data OpenStreetMap contributors, Microsoft, Facebook, Inc. and its affiliates, Esri Community Maps -contributors, iviap laye

3rd Party Stakeholder









Drainage Communities

This is drainage community reference DC_03 which is within the Belford area.

The drainage community is classified as low priority based upon it containing a river water asset discharging to an area without environmental concerns.

The DWMP recommends that no investment is required due to the performance of the storm overflow and level of internal property flood risk in the catchment. The catchment will be monitored for future change.

The application of growth in the catchment has shown that no investment is required at the sewage treatment works.



£890,000



£22,820,000

Benefit